INDUSTRIAL SPACE FOR LEASE

120 Moffitt Street, Stratford, CT

To arrange a tour contact: Scott Zakos O: 203-226-7101 Ext 4 C: 203-257-8559 scott@vidalwettenstein.com

Individual Members

Society of Industrial & Office Realtors

R

0

SI



f in O

719 Post Road East, Westport, CT 06880 www.vidalwettenstein.com

RARE HIGH – BAY WAREHOUSE / MANUFACTURING Single Tenant Building

Property Highlights:

- Well maintained property with many uses including; warehouse distribution and manufacturing
- One story masonry building
- Ample space for truck turnaround
- Asking rate: \$11.95 PSF + NNN (\$3.25 PSF)
- Separately metered electric & gas
- Visible from I-95
- I-95 traffic count is: 108,000 vehicles per day

Location: Easy access from I-95 Exit 30 & 31, Surf Avenue/ Honeyspot Road

SPACE DETAILS

Space Area: 41,707± SF

Zoning: MA Zone

Parking: in common 55±

Office/mezzanine: 2,500± SF

Loading: 4' loading docks

Power: 400 amps, 3 phase

Sprinkler: yes

Ceiling Height: 28' clear

Water/ Sewer: City

Column: 20' x 20' bays



NIDAL/WETTENSTEIN, LLC

in O

719 Post Road East, Westport, CT 06880 www.vidalwettenstein.com






NIDAL/WETTENSTEIN, LLC

f in O

719 Post Road East, Westport, CT 06880 www.vidalwettenstein.com

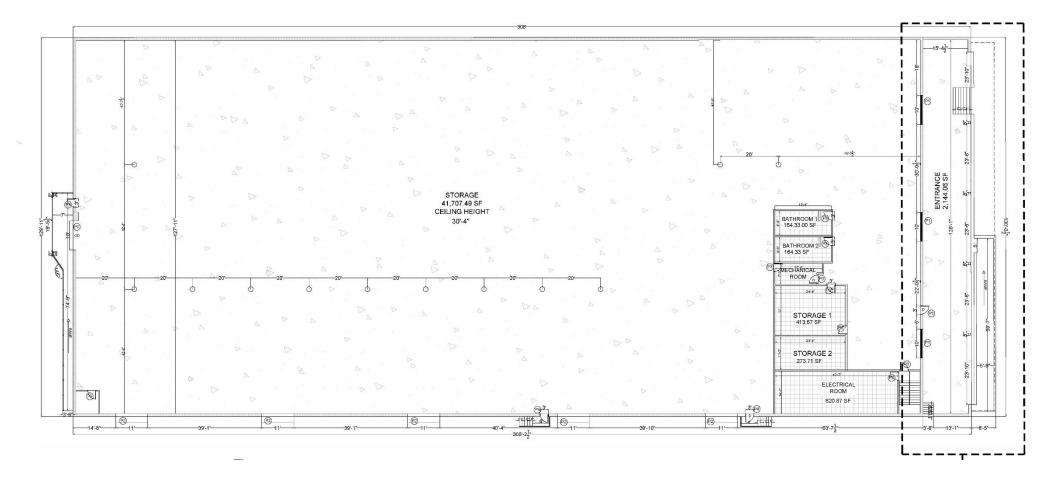




NIDAL/WETTENSTEIN, LLC

f in O

719 Post Road East, Westport, CT 06880 www.vidalwettenstein.com






NIDAL/WETTENSTEIN, LLC

f in O

719 Post Road East, Westport, CT 06880 www.vidalwettenstein.com

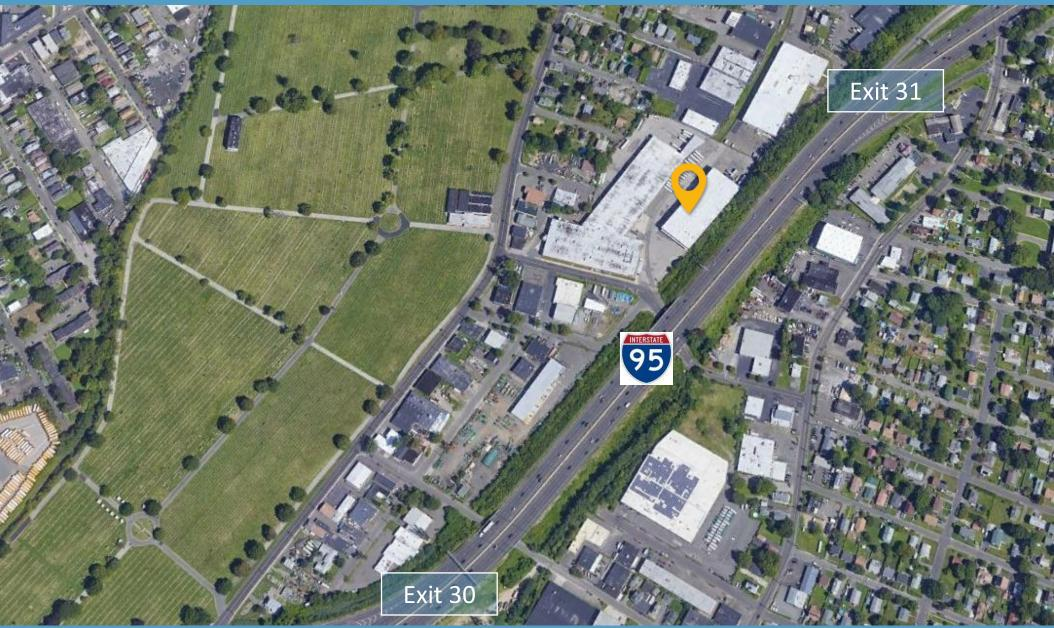




NIDAL/WETTENSTEIN, LLC

f in O

719 Post Road East, Westport, CT 06880 www.vidalwettenstein.com





NIDAL/WETTENSTEIN, LLC

f in O

719 Post Road East, Westport, CT 06880 www.vidalwettenstein.com

2024 Town Profile

Stratford, Connecticut

General

ACS, 2018–2022	Stratford	State	
Current Population	52,436	3,611,317	
Land Area mi ²	17	4,842	
Population Density people per mi ²	3,000	746	
Number of Households	20,821	1,409,807	
Median Age	47	41	
Median Household Income	\$91,025	\$90,213	
Poverty Rate	6%	10%	

Economy

Top Industries Lightcast, 2022 (2 and 3 digit NAICS)	Jobs	Share of Industry
 Manufacturing 	8,914	
Transportation Equipment Mfg		74%
2 Health Care and Social Assistance	3,923	
Ambulatory Health Care Services		40%
3 Transportation and Warehousing	3,214	
Truck Transportation		26%
4 Government	3,064	
Local Government		77%
6 Retail Trade	2,101	
General Merchandise Retailers		26%
Total Jobs, All Industries	29,695	

SOTS Business Registrations

Secretary of the State, March 2024

New Business Registrations by Year

Year	2019	2020	2021	2022	2023
Total	389	547	674	699	723

Total Active Businesses 4.751

Key Employers

Data from Municipalities, 2024

- Sikorsky, A Lockheed Martin Company
- 2 Two Roads Brewing Company
- 3 Ashcroft Industries
- 4 Nuovo Pasta
- 6 Kubtec

Schools

CT Department of Education, 2023-24					Mat as Essential Essentiations 0000 00	,	
School Districts	Available Grades	Total Enrollment	Pre-K Enrollment	4-Year Grad Rate (2021-22)	Met or Exceeded Expectations, 2022-23	Math	ELA
Stratford School District	PK-12	6,743	193	93%	Stratford School District	28%	39%
Statewide	-	512,652	19,530	89%	Statewide	42%	48%

CONNECTICUT





ACS, 2018-2022

Age Distribution

•			
Under 10	4,387	8%	11%
10 to 19	5,923	11%	13%
20 to 29	5,664	11%	13%
30 to 39	6,376	12%	13%
40 to 49	5,988	11%	12%
50 to 59	8.307	16%	14%
60 to 69	8.015	15%	13%
70 to 79	4.873	9%	7%
80 and over	2,903	6%	4%

State

Race and Ethnicity

Race and Ethnicity			State
Asian	1%		5%
Black	9%		10%
Hispanic or Latino/a	14%		17%
White		73%	64%
Other	3%		4%

Hispanic includes those of any race. Remaining racial groups include only non-hispanic. 'Other' includes American Indian, Alaska Native, Native Hawaiian, Pacific Islander, two or more races.

Language Spoken at Home English Spanish	Stratford 9 12%	State	
Educational Attainment	Stratford	State	

Educational Attainment Stratford High School Diploma Only

26 29% Associate Degree 8 8% Bachelor's Degree 22 23% Master's Degree or Higher 16 19%

Housing

ACS, 2018-2022	ottationa	otato
Median Home Value	\$323,800	\$323,700
Median Rent	\$1,554	\$1,374
Housing Units	22,083	1,531,332
	Stratford	State
Owner-Occupied		66 83%
Detached or Semi-Detached		65 78%
Vacant	6 8%	

Stratford

State

Smarter Balanced Assessments



2024 Town Profile Stratford, Connecticut

Labor Force

CT Department of	r Labor, 2023
Employed	
Unemployed	

State
1,822,090
71,113

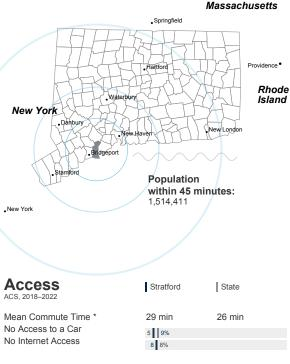
Unemployment Rate Self-Employment Rate* *ACS. 2018-2022

4 4% 10 10%

Stratford 25.867

1.205

Catchment Areas of 15mi, 30mi, and 60mi



Commute Mode

Public Transport Walking or Cycling Driving Working From Home *

4 4%	
1 3%	
	80 82%
12 13%	

Public Transit

CT transit Service Other Public Bus Operations Train Service

Greater Bridgeport Transit Authority Metro-North

* 5 year estimates include pre-pandemic data

Fiscal Indicators

CT Office of Policy and Management, State FY 2020-21

Municipal Revenue

Total Revenue	\$245,146,997
Property Tax Revenue	\$190,726,606
<i>per capita</i>	\$3,616
<i>per capita, as % of state avg.</i>	113%
Intergovernmental Revenue	\$49,714,746
Revenue to Expenditure Ratio	100%
Municipal Expenditure	
Total Expenditure	\$245,028,124
Educational	\$132,123,348
Other	\$112,904,776
Grand List	
Equalized Net Grand List <i>per capita</i> <i>per capita, as % of state avg.</i> Commercial/Industrial Share of Net Grand List Actual Mill Rate Equalized Mill Rate	\$6,820,084,632 \$130,483 80% 18% 39.64 27.71
Municipal Debt	
Moody's Rating (2023)	A2
S&P Rating (2023)	AA-
Total Indebtedness	\$293,162,209
per capita	\$5,609
per capita, as % of state avg.	206%
as percent of expenditures	120%
Annual Debt Service	\$32,953,327
as % of expenditures	13%

Search AdvanceCT's SiteFinder, Connecticut's most 0 comprehensive online database of available commercial properties. advancect.org/site-selection/ct-sitefinder

About Town Profiles

The Connecticut Town Profiles are two-page reports of demographic and economic information for each of Connecticut's 169 municipalities. Reports for data are available from profiles.ctdata.org

Feedback is welcome, and should be directed to info@ctdata.org.

These Profiles can be used free of charge by external organizations, as long as AdvanceCT and CTData Collaborative are cited. No representation or warranties, expressed or implied, are given regarding the accuracy of this information.





