OFFICE SPACE FOR LEASE

19 Ludlow Road, Westport, CT





VIDAL/WETTENSTEIN, LLC







719 Post Road East, Westport, CT 06880 www.vidalwettenstein.com

19 LUDLOW ROAD, WESTPORT, CT

OFFICE SPACE FOR LEASE

SPACE DETAILS

1,432± SF available on 3rd floor

Location: Convenient to downtown & train

Parking: Ample garage and surface parking

Attractive Price: Only \$24.00 / RSF

Upgraded common areas

Elevatored building

Professional setting

Location: Convenient to exit 17, I-95

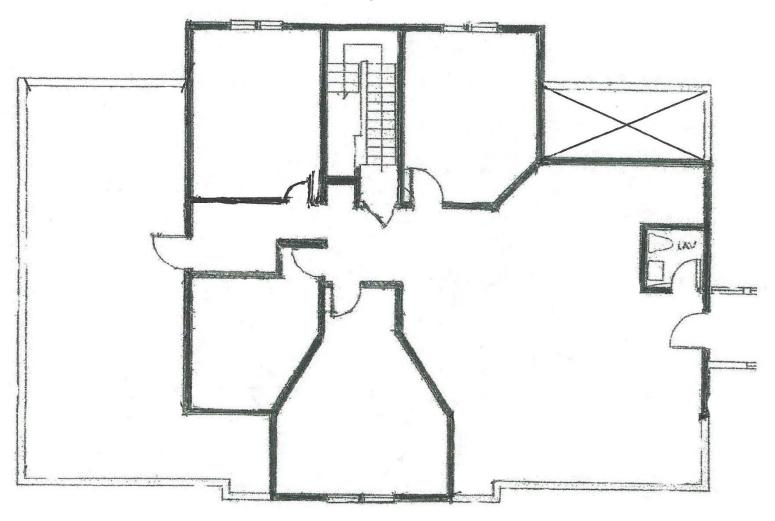






19 LUDLOW ROAD, WESTPORT, CT

1,432 Square feet

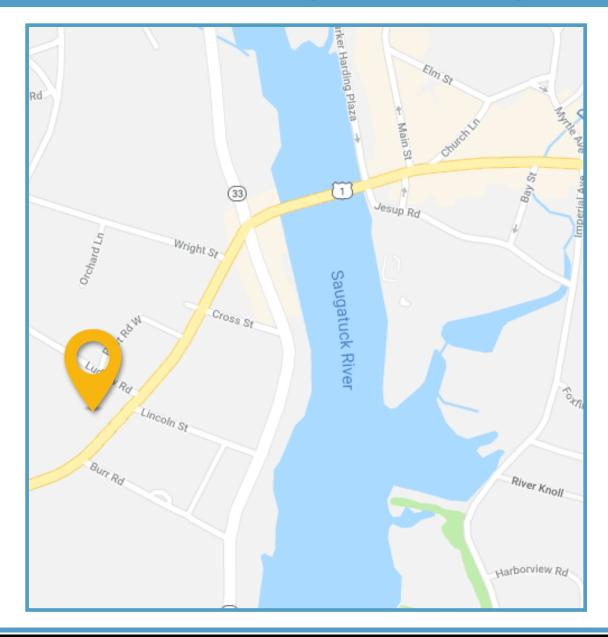








19 LUDLOW ROAD, WESTPORT, CT









Westport, Connecticut

General

ACS, 2018-2022	Westport	State
Current Population	27,232	3,611,317
Land Area mi ²	20	4,842
Population Density people per mi 2	1,364	746
Number of Households	9,725	1,409,807
Median Age	46	41
Median Household Income	\$242,868	\$90,213
Poverty Rate	5%	10%

Economy

Top Industries Lightcast, 2022 (2 and 3 digit NAICS)	Jobs	Share of Industry
1 Professional, Scientific, and Tech Svc	3,130	
Professional, Scientific, and Tech Svc		100%
2 Retail Trade	2,487	
Food and Beverage Stores		28%
3 Finance and Insurance	2,201	
Securities, Commodities, & Financial Inv.		63%
 Health Care and Social Assistance 	1,865	
Ambulatory Health Care Services		45%
6 Government	1,729	
Local Government		90%
Total Jobs, All Industries	18,030	

SOTS Business Registrations

Secretary of the State, March 2024

New Business Registrations by Year

Year	2019	2020	2021	2022	2023
Total	541	586	643	570	636

Total Active Businesses

Key Employers

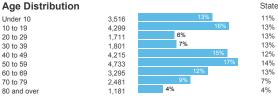
Data from Municipalities, 2024

- Bridgewater Associates
- 2 Town of Westport Public Schools/Government
- 3 Westport/Weston YMCA
- 4 Ed Mitchell Inc.
- Gault Inc.

Demographics

ACS, 2018-2022

Age Distribution



Race and Ethnicity

		State
Asian	5%	5%
Black	2%	10%
Hispanic or Latino/a	9%	17%
White	80%	64%
Other	5%	4%
Hispanic includes those of any race. Remaining		-

Westport

5 12%

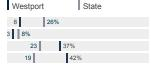
Westport

Language Spoken at Home

English Spa

Spanisn	
Educational Attainment	Westport

High School Diploma Only Associate Degree Bachelor's Degree Master's Degree or Higher



State

State

Housing

7100, 2010 2022	•	
Median Home Value	\$1,207,700	\$323,700
Median Rent	\$2,143	\$1,374
Housing Units	10,342	1,531,332

Owner-Occupied Detached or Semi-Detached Vacant

Statewide

Westport	State	
	66	89%
	65	93
6 8%		

42%

Schools

CT Department of Education, 2023-24

School Districts	Available Grades	Total Enrollment	Pre-K Enrollment	4-Year Grad Rate (2021-22
Westport School District	PK-12	5,333	54	97%
Statewide	-	512,652	19,530	89%

Smarter Balanced Assessments Met or Exceeded Expectations, 2022-23 Math ELA Westport School District 80% 78%







48%

Westport

Westport, Connecticut

Labor Force

CT Department of Labor, 2023 Employed Unemployed

12.560 1.822.090 443 71.113

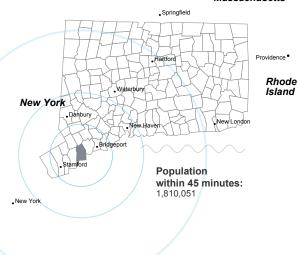
Unemployment Rate Self-Employment Rate* *ACS. 2018-2022

3 4% 10 20%

State

Catchment Areas of 15mi, 30mi, and 60mi

Massachusetts



Westport

Access

ACS, 2018-2022


Mean Commute Time * No Access to a Car No Internet Access

40 min 26 min 2 9% 2 8%

State

Commute Mode

Public Transport Walking or Cycling Driving Working From Home *



Public Transit

CT transit Service

Other Public Bus Operations Norwalk Transit District Train Service Metro-North

Fiscal Indicators

CT Office of Policy and Management, State FY 2020-21

Municipal Revenue

2/2

Total Revenue	\$227,286,620
Property Tax Revenue	\$193,049,773
per capita	\$7,014
per capita, as % of state avg.	218%
Intergovernmental Revenue	\$19,451,923
Revenue to Expenditure Ratio	101%

Municipal Expenditure

Total Expenditure	\$225,007,718
Educational	\$138,531,730
Other	\$86.475.988

Grand List

Equalized Net Grand List	\$16,334,520,630
per capita	\$598,795
per capita, as % of state avg.	368%
Commercial/Industrial Share of Net Grand List	11%
Actual Mill Rate	16.71
Equalized Mill Rate	11.71

Municipal Debt

Moody's Rating (2023)	Aaa
S&P Rating (2023)	-
Total Indebtedness	\$111,941,060
per capita	\$4,104
per capita, as % of state avg.	151%
as percent of expenditures	50%
Annual Debt Service as % of expenditures	\$15,065,086 7%



Search AdvanceCT's SiteFinder, Connecticut's most comprehensive online database of available commercial properties. advancect.org/site-selection/ct-sitefinder

About Town Profiles

as % of expenditures

The Connecticut Town Profiles are two-page reports of demographic and economic information for each of Connecticut's 169 municipalities. Reports for data are available from profiles.ctdata.org

Feedback is welcome, and should be directed to info@ctdata.org.

These Profiles can be used free of charge by external organizations, as long as AdvanceCT and CTData Collaborative are cited. No representation or warranties, expressed or implied, are given regarding the accuracy of this information.







^{* 5} year estimates include pre-pandemic data